

its fame. This location, as such, is somewhat unassuming and doesn't immediately stand out in comparison with so many other pretty locations on the planet or island.

No offense—the resorts here are very nice, comfortable and intimate and provide for a very enjoyable and relaxing get-away. Seemingly endless coastlines

extend into the horizon. So why here, three hours away from the main tourist areas around Denpasar and Nusa Dua?

#### **Liberty Wreck**

One reason could be the *Liberty* wreck, one of the main dive attractions in the Tulamben area, and certainly one that holds fame beyond Bali.

This 120m wreck is said to be one of



the easiest to dive, and sure enough, it lies just off the beach and a very short 35m swim from the coastline. It is lying on its starboard side parallel to the beach with the keel pointing towards the coast. It lies port side and some of the twisted superstructure seems to be just below the surface. The wreck is indeed very nice because it is so accessible and covered with interesting growth. It is a good hiding place for a wide variety of sea life. As a wreck for wreck fanatics, it is probably less interesting as, for one, there are no artefacts to recover.

It is a WWII wreck indeed. It was a casualty of a Japanese torpedo. But the wreck actually first sat on the beach for more than 20 years, during which period everything worthwhile salvaging, including her propeller was removed. The Liberty, not to be confused with a Liberty class vessel, was a cargo ship carrying rubber and railroad parts from Australia to the Allied forces in the Philippines, when she was struck by a torpedo in the nearby Lombok strait on January 11, 1942.

Two US destroyers took her on tow towards Singaraya hoping she could be repaired, but she was fatally wounded and took on too much water. She was then beached at Tulamben in an effort to keep her from sinking, but there was

no time to salvage her cargo before the Japanese invaded Bali. She then sat here for over two decades until 1963 when Bali's highest mountain and volcano erupted violently and created earth quakes that rolled the ship off the beach and broke the hull in several pieces.

Paper frog fish in gorgonian on the *Liberty* wreck It is no longer advisable to penetrate the wreck as it is starting to break up, and the steel is very fragile in places. But is still a haven to go look for creatures.

On my first dive Leven cauaht a glimpse of the elusive pygmy sea horse. This was my first sighting of the species, and I was absolutely taken aback. I could not believe how small it was. Amazing... and truly pyamy, indeed. No wonder that they were only discovered in recent years.

We started the dive off the stern,

which was decorated with majestic fan corals, and to the right, we saw the stern gun that was hastily retrofitted to the *Liberty*. This wreck is like the gardens of Babylon as regards to fan corals and other hanging or

BID Professionals

-BID Nusal stand specialists - 400 Professionals

- Photographic vide o packages (Macro to Mola Mola - Saferi Ophons/Courses (IANT)

- Divers a families non-divers

- Processionals

- Saferi Ophons/Courses (IANT)

- Divers a families non-divers

- Processionals

- Photographic Vide operations (IANT)

- Saferi Ophons/Courses (IANT)

- Divers a families non-divers

- Photographic Vide operations (IANT)

- Divers a families non-divers

- Photographic Vide operations (IANT)

- Photographic Vide operations (IANT)


- Saferi Ophons/Courses (IANT)

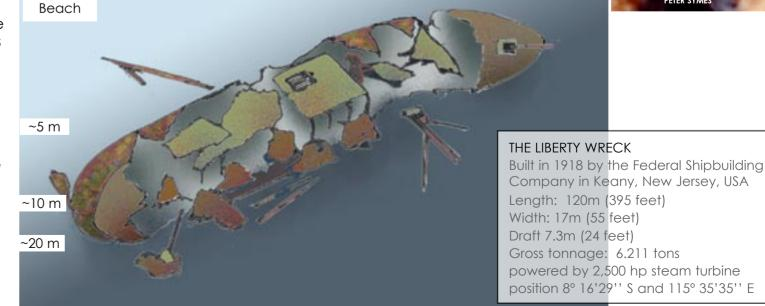
- Divers a families non-divers

- Photographic Vide operations (IANT)

- Pho

What everyone is looking for. This little fella I saw on my first dive at the Liberty wreck skitting around the coral to avoid the light

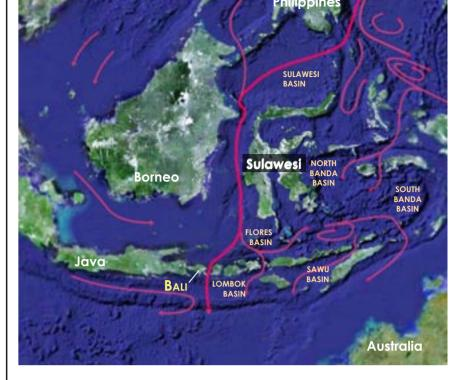




Mount Agung is Bali's landmark. It produced a major devastating eruption in 1963. Hard to believe on such a beauti-Bal ful and peaceful day as this resort I had a stack of yummy hot panprotruding corals, and within the branchcakes waitina. es we see seahorses, shrimp, crabs, paper frogfish and a coupe of hawkfish. Giant barrels Hiding in the wrecks, we see a school In the opposite direction, towards the of grunts and trumpetfish dart around as travellies patrol the water above the wreck. The most obvious route to take first is the swim along the superstructure solidified outlet into the sea, there is of the wreck as it lies at it deepest point. One thing to be said about the wreck to have our next dive. This site is quite however is the early bird gets the worm. different and characterised by mas-Get up early! It is said to be the most popular dive site in Bali, so it gets many almost like a plantation, and a bit survisitors on a good day in the high season. Some of these visitors are driven all the way up from the major resort areas on the southern coast, so those who reside in the Tulamben area will have a branches very closely and every other couple of hours head start. I took looking critters. Again, my trustu dive a pre-breakfast dive with my guide and we had the wreck virtually to ourselves. not have film enough, and while I was It was wonderful, and back at the BOTTOM LEFT: Rice is the BELOW: Giant barrels sponges can main crop in the island be found together in large groups



eastern end of Tulamben bay, and just past that massive lava river has it's now another bluff under which we are going sive barrel sponges everywhere. It looks real. The diving is easy here. There is little or no current and no need to move far anyway. The devil is in the detail here, so what you want to do is inspect the coral nook and cranny for exciting and weird guide, Semut, proved to have a stunning eye for spotting even the smallest and most camouflaged creatures. I simply did taking one shot, he was over at some-



Why are the Balinese waters so rich?

# The indonesian Throughflow

The source of the species richness in Balinese waters stems for Bali's strategic position in the great systems of currents known as the Indonesian Throughflow. It all starts east of the Philippines where the contantly blowing of the tradewinds and the ocean currents forces huge masses of water up against the Philippines, where it is trapped and forced southwards. Most of this current, are directed by ocean bottom morphology to flow into the Sulawesi basin and down between Borneo and Sulawesi - the fat red arrow on the figure above. The only thing sitting in this giant current's way is the lesser Sunda Islands, predominantly Bali, Lombok, Sumbawa, Flores and Timor with Bali sitting right in the ideal position to be benefit from this flow. Approximately 25% of the total outflow into the Indian Ocean is passing through the 35km wide strait between Bali and Lombok, which is one of the main reasons that Bali is so

immensely diverse. Every bit of flshlife, plankton and eggs that gets swept away pass through

But that is not all, Bali, unlike most of the rest of Indonesia also recieves water from the Indian Ocean as well. While there is a net outflow from the Pacific into the Indian ocean, there are periodic cycles that lets in water from the Indian ocean and with it, it's creatures, into Balinese waters. The ocean south of Bali is location for one of Indonesias five major seasonal upwellings, the others being at West Sumatra, Makassar strait, South Java and Banda sea. These upwellings bring cold but nutrient rich water up from the deep basins to the surface. In Bali's case this happens during the south east monsoon, where the easternly winds generate a strong westward current along Java, which turn pulls water of from the deep ocean basins south of Bali.





ABOVE: Tirtagangga Water Palace. LEFT & ABOVE RIGHT: Statues at the Water Palace. RIGHT: Diver explores slope with sponges

thing else waving me toward him to see what he found. I just went from spot to spot. It was, however, all very relaxed.

Once I got back inside and uploaded my dive profiles onto my laptop, I saw that my average air consumption was very low about half of what an average dive back home would have required. I had no problems extending my dives well beyond the hour or so, until hunger or craving for coffee drove me out of the water. With all the stuff going on in the shallows, you just can't help hanging around as long as your air supply lasts.

## Tirtagangga Water Palace

A favourite day excursion from Tulamben is the Tirtagangga Water Palace. Tirtaganga, which in Balinese means "holy water of the Ganges", was once home to royalty. The gardens and pools at the Tirtagangga Water Palace are now open to the public. Locals and tourists alike enjoy bathing in the pools fed by naturally filtered fresh

water aushing from under an ancient Banyan tree perched on the mountain upon which the palace gardens reside. It is said that the waters here have healing qualities that lead to long life and health.

The modest palace was built by one of Bali's last kings, Anak Agung Anglurah Ketut, in 1947. The Raja of Karangasem was inspired to build the palace and gardens after a tour of the Versaille Palace in France. The Raja chose the location for its view that overlooked his kingdom and named the gardens after the holy river Ganges in India, which is known for its healing powers.

We took a cab up the steep curving road that led us to the water palace. Our friendly cab driver was also a knowledgable tour guide and led us





Traditional wood carving

to strategic points along the way where he stopped to let us take photographs of the majestic countryside and mountainous terrain terraced in the traditional style with rice paddies climbing up the steep slopes.

Once we arrived, we paid a nominal entry fee and were led by a kindly young priest who told us the story of the palace and the royal family that once lived there. Tragedy struck the palace gardens in 1963, when the volcano, Mt. Agung, erupted destroying much of the palace and statuary that graced its gardens and pools.

A continuing effort by the local community, priests and government leaders is helping to restore the gardens to its former glory. Local craftsmen and artists are rebuilding

or renovating the damaged palace villas, which can be rented out by guests, as well as renovating the mythical statues that watch over the reflective pools.

Indeed, the statues, which characterize various gods and spirits, seem to float on the surface of the reflective pools. There are also steps throughout the pools upon which Balinese dancers dance during special events and festivals. Beautiful flowering trees and shrubs shower the gardens with brilliant colour and lovely flowers while elegant fountains carved of stone give life and sound to the reflective pools.

With a small fee that went to the maintenance of the park, the priest gave us an additional opportunity to see a slice of life

LEFT; Moray eel gets the works wash at a cleaning station with cleaner shrimp. BELOW: Nudibranch

behind the palace where fields of

regional crops and wrippling rice

paddy terraces are cultivated by

lies who watch over the fields and

scare away ravinous birds with loud

shouts from small grass huts on stilts

and a multitude of home made noise makers that spin in the wind.

We walked through the fields

of sweet potato, corn, rice and a

spinach-like green leafy vegetable.

Small canals irrigate the fields with

rushing cold fresh mountain water.

Children and families can be found

bathing in them and cooling them-

selves from the ever-present heat

and humidity.

the local farmers and their fami-



Bali

#### The VW bus


We were setting out for another early pre-breakfast dive on a beautiful crisp morning. This time we were heading for the Tulamben drop-off and, according to Francesca, the dive manager, the fan coral was so big it was beyond belief. I must admit, I was a little bit sceptical—exaggeration is a national sport almost everywhere, but I would soon find out that she was right.

The Tulamben drop-off lies in the opposite end of Tulamben Bay so we had a 20 minute pleasant cruise before we arrived at our destination. Meanwhile, to our left, behind the beach and above the palm trees we could enjoy the sight of majestic mount Agung in the background.


When we congregated in the shallows, we came down onto a school of blue-spotted maskrays, some of them kept hiding in the sand only with their piercing eyes sticking out. They certainly don't have a winning appearance, but they let me creep very close to take the picture of just their eyes. We grouped and went on down the slope to explore the lava ridges, which from above, must look like a three-fingered hand jutting out from the coast with sandy areas between the fingers. On these ridges or narrow plateaus were fertile coral gardens with all sorts of corals swaying gently in the little current we encountered here. Small gorgonians were everywhere, black corals, sponges and table corals. I traversed the "index-finger", hum-

Detail of Balinese sculpture


X-RAY MAG: 7:2005 EDITORIAL FEATURES TRAVEL NEWS







CLOCKWISE FROM LEFT: Detail shot of soft coral; The white stripes are spicules, a sort of an internal skeleton. A well camouflaged commensal Shrimp, Spanish Dancer. INSET: tiny coral goby, a striped sleeper, *Trimma grammistes* 



ming a tune, minding my own business and looking around when I saw it—The Big Gorgonian. It was still some distance away, but I couldn't believe how it dwarfed the diver nearby. It seemed like it could hide a VW minibus. I moved closer and was struck by awe. It stood out like a Vincent van Gogh painting and resembled a blossoming cherry tree.

I had mounted my very wide-angle fisheye setup for this dive. It can almost photograph my eyebrows and heels at the same time, but I actually had to back up and then some to get this giant radar antennae fitted within my viewfinder. It was very impressive and by far the biggest fan coral I've ever seen. At about 30m you can't, however, hang around forever to admire this stunning creation, so I reluctantly started nudging myself up the slope again.

At my left, I had a very interesting dropoff falling vertically 10-20m down to a sandy bottom, a place I certainly would like to explore further the next time I visit this



TRAVEL NEW



CLOCKWISE FROM LEFT: Braincoral; Egg rolls at Scuba Seraya's restaurant; A villa at Scuba Seraya; Pink Plumera flowers; A cluster of nudibranchs at Tulamben, Bali



magical spot.

It looked like the current here ran perpendicular to the lava-finger and was forced up over it bringing the plankton and minuscule food particles right into the fanning tentacles of the corals. Further up, at mid-depths there was a



bed of table corals where schools of cardinalfish were hiding inside the fronds.

#### Dining by the waves

The central meeting place for divers and guests at Scuba Seraya is the deck of the café in the centre of the resort. Here,

guests can relax, socialize, plan their dives and look up fish and other creatures in guide books provided while gazing at the waves tumbling onto the beach and the small wooden fishing boats passing by far off on the horizon. There are some wonderful sunrises and sunsets to be enjoyed here.

While the new restaurant is being developed, the café serves a full menu of breakfast, lunch and dinner. On the menu, guests will find a variety of fresh

and tasty dishes of local Balinese cuisine as well as some Western fare.

Favourites on the dinner menu include egg rolls with peanut sauce, a spicy Balinese grilled chicken dish called megoreng prepared in coconut cream and served with peanut sauce, rice and fresh vegetables, and nasi goreng, another spicy Balinese dish served with an egg sunny-side-up on top of a heaping mound of stir-fried rice and vegetables. On the side, you will find a special braised spinach-like leafy vegetable salad with spicy peanut sauce called gado gado—delicious and healthy.

For dessert there is a sweet dish of caramelized fried small finger bananas called godoh served with ice cream excellent with Balinese coffee, which is also quite popular at breakfast time when divers can grab a quick continental breakfast before a morning dive or relax with a full Western style breakfast of bacon, eggs or omelette and toast or pancakes.

The lunch menu includes the Balinese rice dishes as well as pasta, fresh salads with tomato, olives and feta cheese, mushroom soup and sandwiches. For tra-

ditional Balinese recipes, please visit www.baliguide.com.

#### Blessing the **Dive Centre**

The local Balinese people live with their religion well intearated into their daily lives. Each day the women prepare offerings of flowers and

fruits in small hand woven baskets that are placed along major pathways and intersections at the work place, outside and inside the home. It is believed that the gods and spirits of ancestors pass

along these paths each day and so must be honoured with offerings and incense.

So, when a new building opens like Scuba Seraya's new dive store and deck,

a priest must be called in to do a proper blessina for the future safety and prosperity of the centre and the people who work there and visit.

As guests of the resort, we were invited to attend. All day long, preparations

were made in the decoration of the new building and deck with flowers, candles and palm leaves as well as an elaborate display of offerings of fruit, flowers, rice cakes and grilled whole chickens set out





as offerings during the ceremony.

Soon, all the resort staff appeared donning their fancy sarongs and headdresses that were usually saved for special occasions such as this blessing.

A priest was called, who came with incense and incantations. After a

lenathy meditation and several holy songs, there was a sacrifice of a small chicken upon a coconut shell and the priest blessed all the corners of the dwelling with holy water. Then, he blessed all the people who attended the ceremony with holy water and

prayer. With the priest's work done, the participants turned to celebration—singing, dancing, eating and drinkina.

Partying the Balinese way apparently also means consuming copious amounts of arak (or arrack)—a locally produced aromatic liquor. I can't say whether this version, which was passed round the circle this evening was moonshine, but it did come in a plastic flask from some soda drink. And, wow, was it not smooth! It had the bouquet of spent jet fuel and could possibly be used to strip the paint off my old desk. Yet, as a mood elevator, it did it's thing, and soon everyone was carried away in some entertaining song-dance where the dancer in the circle challenged the next with a song to take a drink and take over the dance.

Being a tourist didn't mean that I was spared from this ritual, so I had to have a go at it too. I think I took the prize for the most humorous interpretation of traditional Balinese dancina that evening, judging from how they all cracked up and rolled over laughing. Well, after that, we all became true friends. As they say, when in Rome do as the Romans...

ABOVE LEFT: Rice paddies on Bali. LEFT: Priest blesses Scuba Seraya's newly built diving cabana with insense and offerings of fruit (ABOVE RIGHT) and handmade gifts



## Night dive

Having this fabulous house reef just 20 metres from the deck where we had our dinner and Balinese coffee encouraged us to have a night dive before a late supper. In the tropics, night drops like a ton of bricks—it becomes pitch black moments after sundown, and the sky turns a deep black velvet with an unbelievable amount of stars draped across its face.

But even without sunlight shining on the dark sand of the Tulamben sea floor, the human eye is still capable of picking out the surroundings. With a healthy local stock of scorpionfishes, I wasn't so inclined to feel my way forward, and anyway we were on the lookout for the blue-ringed octopus



A clam shoots off an impressive long stream of sperm



24 X-RAY MAG: 7: 2005



LEFT: a couple of the elusive garden eels poke their heads out of the dark sandy floor of Tulamben.

RIGHT: Scorpion fish are everywhere in the shallows

INSET: Harlequin Shrimp



that was spotted here a little earlier in the week.

I went out with the resort's English instructor, James, into the black night. We saw so many commensal shrimps, juvenile fish, various cupcorals, crinoids, brittlestars, nudbranchs and almost omnipresent seahorses, that we were almost disgusted with ourselves. We were so blessed with such a magnificient dive. It was like a double-length movie that we didn't want to end. There was such a plethora of species out that night. Everywhere, there was something to see, and we just kept moving.

Alas, no blue-ringed octopus. It wasn't going to happen this night. After 1½ hours of pure joy, we two seasoned instructors finally emerged out of the water with goofy, happy expressions on our faces and spent bodies starving for supper. A heaping mound of steaming Nasi Goreng was already waiting for us on the table.

## Diving Batu Kelebit

The Kelebit Rocks are said the be a good place to observe large pelagics. At this site, we find a series of three steep coral-covered ridges fanning out from the coast with channels of white, not black, sand in between. It is also a place where it is possible to go

very deep if you follow the ridges all the way down. They end in a sandy slope at about 70m, a depth that should certainly not be approached on ordinary single tank scuba equipment.

A number of big sharks have been observed at depth at this site, but not as frequently as they once were. Most sightings have been made down at the 50-60m range.

Sightings include great hammerheads, thresher sharks, mantas and molas (sunfish) and the rare whaleshark. Also, schools of barracudas, jacks and tuna are best spotted here. The reason for this seems to be that because of the local morphology, Batu Kelebit receives deep offshore water that



A colourful nudibranch lies on a slope of a reef explored by a diver



X-RAY MAG: 7:2005

TRAVEL

NEWS EQUIPMENT BOOKS SCIENCE & ECOLOGY EDUCATION PROFILES PORTFOLIO



black corals, sponges, gorgonians and every other imaginable encrusting animal.

#### **Northwest**

Close to Bali's northwest corner, we find Majangan Island, another of Bali's famous dive sites and probably the first recognised dive location. It is part of the West Bali National Park and is protected by a great bay, which gives rise to an exceptional visibility and good diving even during the rainy season. The light currents that gently sweep the steep dropoffs are just right to provide the optimum living conditions for a lush abundance of gorgonians. Gorgonians are dependent on current to bring them the plankton upon which they feed, but too strong currents will break their delicate structure.

The impressive walls with overhangs of soft corals and gorgonians are a hallmark of Majangan Island. It is not the best site to see large pelagics and some of the reefs in the shallows have suffered heavily from coral bleaching due to the severe effects of El Nino in the late 1990's.

> Schooling Cardinal fish ducks in and out of the coral at the Tulamben dropoff

Tiny square crab among soft coral fronds. It is quite defensive of its territory but in this case it seems to be unsure of how it going to take on the intrusive camera.

also brings in nutrients and plankton.

Because of this, the temperatures here also seem to be on the cooler side, especially at depth, but then it also comes with quite a good visibility at depth. There is a bit more turbidity in mid-water where the plankton seem to congreaate.

#### Diving Batu Kelebit

We decide to head for the depths straight away and not hang around at shallower depths for the first part of the dive. Down and down I go until I feel the tinge of narcosis and an unruly stomach round 45m where I stop my descent. I can see all the way down to the sandy bottom

After a week of daily +30m dives, I am on the verge of pushing the edge. My buddy descends to about 55m. I swim across the ridges while ascending gradually, keeping just ahead of a decompression obligation. On the other side of the big ridge I see them—Sharks—the first ones I have spotted after a week of intense macro photography. These were the usual white tips resting on the bottom. They lifted off the bottom and swam away once they caught a glimpse of us under-designed bubble-expelling noisy creatures with weird metallic protrusions.

The ridges themselves were covered with a very rich and diverse growth of hard corals,







White plummera flowers at the King's Gardens

At depth there is even an interesting little wreck called by many as the Anchor wreck after the anchor was found in the shallows far above the wreck itself. The wreck, which is rather broken down and mostly consists of scattered timbers and remains, does however lie in the 40-50m range just beyond the 40m recommended depth limit for recreational divers. Under all circumstances, it is in a depth range that will give you very short bottom time or send you directly into a decompression obligation. For those trained in decompression

However, a word of caution is warranted—the depths around Majangan often run down between 40-60m, and one is easily tempted to push the limits here. It also said

while decompressing.

procedures, the shallower parts of the reefs provide plenty of entertainment

to be the site where more divers get decompression sickness than anywhere else on the Island.

#### Secret Bay

Also in the northwest Bali, but facing the Java and the Bali Strait, we find Gilimanuk Bay also known as Secret Bay, which is, however, something of a misnomer since this is where the ferry from Java lands and is probably the best mapped of all the waters around Bali. The bay is only a couple of kilometres across, quite shallow and lined with mangroves and very little of the colourful corals that attract divers elsewhere.

So what's the attraction here? Well, the bay is the only bay along the Bali Strait that is subject to strong currents, and because of these huge exchanges of water, Gilimanuk has become a very interesting place—it

acts as a natural protected fish nursery and natural aquarium for fish

Here the macro-photographer can find both rare subjects such as dragonets, shrimpfish, various odd gobies, juvenile batfish as well as excellent circumstances for photographing critters in general. Here, a lot of species can be found at shallower depths than anywhere else on the island, and the fish and invertebrates seem to be in a very good feeding condition thanks to the daily influx of nutrients into the bay. Due to the tidal currents constantly flushing the bay, visibility can be vary a lot—so can the temperature where bay and upwelling ocean waters mix to produce some surprising cold fronts for the unsuspecting diver.



# EXTENDED RANGE RECREATION





X-RAY MAG: 7:2005

#### Diving in Bali for the Physically Challenged

Exploring the shipwreck at Tulamben, drift diving with Mola Mola at Nusa Penida, and experiencing the clear water and vibrant colours of the marine life at Menjangan should be available to everyone to enjoy. Bali has some of the best diving in the world.

Yet, in reality, it is not so easy for some to achieve. A growing number of divers are struggling to find diving facilities which can assist them with their diving needs. This growing sector of the diving market is the population of divers who are physically challenged.

Able bodied divers may take the sights and sounds of the underwater realm for granted. However, for many of the physically challenged, these sensations can be magnified underwater. Diving for them means a unique opportunity to move freely, weightlessly, without restriction and out of a wheelchair.

In 1990, diving professional Maurice Parry founded the International Association of Handicapped Divers (IAHD). Today, there are litterally thousands of IAHD instructors around the world certifying thousands of new physically challenged divers each year.

Through special standards developed to allow disabled individuals to complete performance requirements and gain certification, the IAHD helps physically challenged individuals dive independently or with a trained able bodied buddy. So, there is a structure in place to give physically challenged individuals the skills to dive and enjoy the underwater world.

But the reality in most places, including Bali, is that there are few dive centers that are equipped to deal with this population of divers. So, often times, these divers are turned away or appropriate water entry and exit and in-water protocols are not properly addressed.

But there is one dive center that



ABOVE: Cuttlefish displays its stripes for the camera LEFT: Pink coral found at depth at Tulamben

promotes the philosophy that scuba diving is an activity that can be enjoyed by both abled and disabled divers alike. The owners of Bali International Diving Professionals (BIDP), Avandy and Luci provide education services and support for divers who have physical challenges and their families. Avandy is an IAHD Instructor and the BIDP center continues to be the only certified member of the IAHD in Bali. They also offer training to able-bodied qualified divers who wish to become a dive buddy for divers with

disabilities.

It is hoped that more centers such as BIDP and dive instructors will consider extending their services and educational training to physically challenged individuals while sharing the immense natural beauty and cultural treasures both above and below the water.

For more information on IAHD, please visit: www.iahd.org

For more information on BIDP. please visit: www.bidp-balidiving.com ■



Meet the people who bring you the stories



## Support your magazine Give to the Contributors Fund
















sharks are also common here. The coral cover seems to be predominantly leather corals with some gorgonians where the current is less severe. The north end of the area mostly resembles the Tulamben area with its black sands and gentle slopes full of life. Whereas, the southern part around the island is dominated by the current, which continues south and even down the slope. It is something that might drag the unsuspecting diver a fair bit further downwards than expected. Watch the depth and the current here. Keep to the right and go behind the island to find some shallower areas in which to end your dive.

Amuk bay

This area holds some of the most exciting but also most challenging dive sites on the island, again due to the sometimes ferocious currents. Sharks are seen on virtually every dive. Molas are quite frequent and fish life is, in general, very rich. But the swells and swirling currents, especially around the islands of Mimpang, Gili Tepegong and Gili Bahia, can be unpredictable and should be

dealt with accordingly. The upwelling of cold rich water is, however, what brings in a rewarding abundance of pelagic species.

These sites are challenging but can be very rewarding. For instance, at the aptly named Canyon on Gili Tepegona can be draped with schools of sweetlips and fusiliers against a dramatic backdrop of black bolders and steep walls. It is considered by many to be the best dive site here. Under some conditions, the Canyon appears to be filled with fish. However, the currents can be a real issue here. Under certain conditions, a strong and downward spiralling current can be produced.

Conditions need to be assessed closely before entering the water. Because of the currents and the polishing surge, the coral cover is also rather modest, but it is not what this site is about at any rate. It is about the dramatic images and structures made by naked rocks and swarms of fish.

Tangjung Sari

Skimming the literature on Balinese diving, the Tangjung Sari peninsula doesn't seem to get very rosy

It has a bottom of light sand with some scattered rocks and quite sparse cover of corals and hydroids. But first impressions can be deceiving, as the site has been found to be an excellent place to spot a wide range of unusual fish—especially some of the rarer sharks including wobbegongs, nursesharks and strange-looking catsharks, not to

reviews, and as far as first impressions, it

doesn't have much going for it either.



**East Coast** 

RIGHT: Nudibranch

X-RAY MAG: 7:2005

EDITORIAL FEATURES

sentence as Gili Selang, and it is a site

that the dive guides and experienced

repeat visitors talk about a lot

during dinner conversations.

The exposed position does

give rise to some rather wild

drift dives. Great fun, if you

have some experience and

can master your buoyancy,

so you can enjoy the various

especially jacks, barracudas,

trevallies and the occassional

humphead parrotfish. Whitetip

schooling fish who seem to

like to congregate here,

are comfortable in the water,

TRAVEL

travel

# Bali

mention the omnipresent whitetips and the occasional napoleon wrasse. It is also a good site to spot squid and octopus as well as a good variety of stonefish and pipefish. David Pickell and Wally Siagian write in their recommendable guide, Diving Bali, that they have spotted "many oddities" here and mention stargazers, walking scorpionfish and many species of rays of which some are not seen elsewhere on Bali. They also rate this site as one on the most surprising and underappreaciated on the island.

The site has for many years during the day time, been a quite popular destination for snorkelling trips out of the nearby Candi Dasa. But at night, the divers can have it all to themselves, and it is an excellent site for night dives. It is shallow, protected and conveniently positioned just around the corner from Padang Bai.

# Current Carrousels

#### Nusa Penida

Lying across the Badung strait, some 20kms from Bali's east coast, we find Nusa Penida, Nusa Ceningan and Nusa Lembongan. The islands can be reached by dive boat in about an hour from Sanur or Padana Bai. Most dives sites here lie to the north around Lembongan and Nusa Penida and in the channel between Ceningan and Nusa Penida. All dive sites are steep slopes or walls which go down very deep. The water here is fairly cold but often remarkably clear with gorgeous corals and prolific fish life, some turtles, sharks and the seasonal oceanic sunfish—or molas for short, after their latin name mola mola.

Currents can be really strong around these islands because they lie right in the path of the Indonesian Throughflow (see fact file). The Lombok Strait separates the Indonesian islands Bali and Lombok and is the second most important strait through which water is exchanged between the Pacific

> TOP LEFT: A manta ray performs its elegant manuevers in the current off Nusa Penida

RIGHT: The sunfish, or mola mola (it 's latin name, which is also widely used) is one of the great sights that attract visitors from afar. There are three species coming through Balinese waters

LEFT; Bluespotted maskray hiding in the sand with only the eyes sticking out. Apparently in a quite litteral sense







Ocean and the Indian Ocean. The water is also subject to considerable thermoclines jumping from about 24° to 18°C making a good wetsuit more of a necessity rather than just a recommendation. This cold water comes from a 1300m deep basin north of Nusa Penida, which sits as a large barrier to the currents coming from the north and produces strong upwellings of cold water. Consequently, some of these dive sites are not recommended for beginners. It is also a good idea to have your own safety sausage and a signalling device for attracting attention at the surface.

#### Nusa Penida

The main points of interest diving Nusa Penida, the largest of the three islands in the group, are the large pelagics such as giant trevally, sharks, mantas, eagle rays and turtles. The majority of diving at Nusa Penida is drift-diving, and the currents can be unpredictable reaching up to five knots and coming from every possible direction including up and down.

Places on the north coast, on the other hand, offer less extreme currents and a variety of fish that seem to prefer calmer waters. Spectacular barrel sponges and gorgonians can be seen in the deeper waters, sea snakes are very often seen here and occasionally manta rays and schools of chevron barracudas pass by. Also, Gamat Bay is a small sheltered and shallow bay located between Toyapakeh and Crystal Bay and is another of the few places on Nusa Penida where you can do more than drift dive. In the shallow areas, there is a lot of interesting macro life. Malibu Point, on the east coast of Nusa Penida, is said to be the best place to see sharks and schools of large pelagics such as jacks, dog tooth tuna, rainbow runners, sharks and mantas. However, this site is also known to be tricky to dive, and if you are not careful, the current can sweep you off the point and into the strait. Manta Point is a safe bet to see manta rays, but the site can be hard to reach in the swell, which is usually quite strong, giving you a rough ride on the way there.

#### Lembongan Island

Lembongan island lies northwest of Ceningan island but is larger with shallow areas where there are seaweed farms and manarove forests. It is a fairly small island with pristine unspoilt beaches. With its adjacent deep water trenches, the main attraction at Lembongan Island is the common encounters with the curious molas feeding off large plankton and jellyfish. They can also often be seen at cleaning stations with attendant cleaner wrasse.

The sunfish season on Lembongan starts in July, but the most reliable time to see them is August through September. In some years there have been sightings lasting until November, and often the molas are sighted shortly during March. The best places to spot them are Ceningan channel and Blue Corner in Lembongan. The molas come very close to the reef to certain cleaning stations where they get cleaned by schooling bannerfishes or occasional angelfishes or butterflyfishes. Some believe they come here to mate, but this thought remains a speculation.

LEFT TO RIGHT: Red Goby on coral; rice paddies on Bali; decorative Nudibranch at Tulamben



Scorpion fish excells in camouflage technique and lie everywhere in the shallows.





Blue Corner is a steep slope with overhangs, outcroppings and a wide canyon. This dive site, while quite deep at 30-40m, is a good place to see marble rays and eagle rays. Depending on tide there is either no current or a very strong current. In strong current, you can hide behind some of the outcroppings or overhangs often to find that the rays are also hidina from the current here.

Mangrove Point is named after the manarove forest lying between Lembongan and Ceningan. This is a nice drift dive on a slope covered with huge sponges where you may spot sharks, turtles and tunas. The Ceningan Channel is

characterised by a strong current and by being quite cold, but you might see white tip reef sharks and eagle rays here. Crystal Bay is a part of the channel, which consists of a large sandy area of staghorn corals and mushroom coral blocks that hide big schools of cavalier fish.

Here, we also find the "Bat Cave." This is a cave accessed through a sandy underwater channel where it is possible to surface inside. The cave has a small opening to the sky where all the bats that hang from the walls enter.

Ceningan Point lies at the northern tip of Ceningan island. Here, the currents are strong and unpredict-



able and only few operators go here. It is worth a visit, but is only for experienced divers. A steep wall is beautifully covered with orange soft corals, sponges, a special tube coral and dense schools of reef fishes.

#### Conclusion

How does Bali stick out from the crowd? In Tulamben, the extremely prolific macro-life of the shallows and shipwreck in combination with the molas and the current dives in the cooler waters around the strait does set the destination apart, but so does the special top side ambience of the terraced mountain terrain and Balinese culture. Tulamben is a great place for the discerning photographer and advanced diver. It is also a very romantic getaway for couples. It is not an obvious family destination, at least not for those with small kids who may be better off heading for the fine beaches found in the southern part of the island. Overall, Bali delivers in every aspect. After devastating blows from terrorism three years ago, Bali is once again a blossoming destination.





Support your magazine **BUY AN AD** 



















**Geography** The island of Bali is one of Indonesia's 17,508 islands, an archipelago located south of the equator where the Indian Ocean meets the Pacific. The tropical Indo Pacific region in which Bali is located is considered to be on of the world's richest ecologically biodiverse systems. Bali is in essense a volcanic island with the volcano, Mount Agung, revered as a great spirit by the local people, as its highest peak rising 3.142 meters above sea level. Another peak, Mount Seraya, which lies east of Agung, rises 1174 meters above sea level. Volcanic island with high crater peaks, deep valleys, cultivated lowlands, lush terraced rice fields and thick tropical forests in the highlands.

Capital Denpasar

Time Zone GMT plus 8

**Climate** Tropical, hot and humid. Temperatures range from a high of 31 degrees C (88 F) to 25 C (78 F) low. Highlands are cooler and drier. Lowlands along the coast are pleasantly drier than the main tourist areas in the south. Monsoons. Dry season: April through November; Wet season: December through March

**Health** No major risk. Unlike islands further east in the archipelago, there is no Malaria/Dengue fever in the northeast province of Bali where Tulamben is located. There is a very small risk for these diseases in the rural areas of the islands north-west. Unless you are arand Cholera vaccination is no longer required. Do not drink the water. Buy bottled water from the better hotels and resorts. Watch out for Bali belly, temporarily upset stomach from unfamiliar, spicy foods. Outside higher end hotels and resorts, do not depend on proper heigene. Shower frequently. Dry thoroughly in extensive humidity. It is recommended to dry thoroughly and use medicated body powder when exposed extensively to the heat and humidity to avoid skin rashes and fungus, especially during the wet monsoon

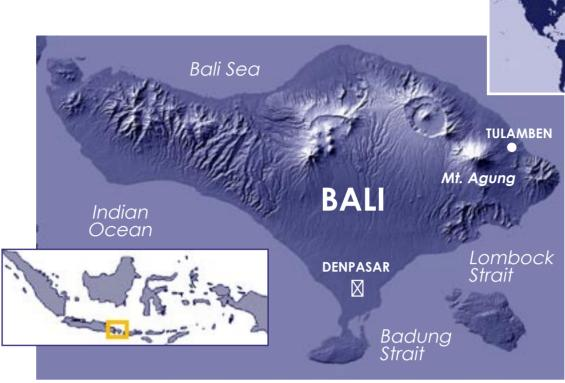
**Population** 2,640,000; Religion: 87 % Hindu, 3 % Christian, 8 % Muslim

**Visa** Travelers from most Western countries do not need a visa and are automatically given a 30 day stay permit upon arrival. Passports must be valid for at least 6 months upon arrival in Indonesia. Indonesian immigration is very strict. No work is permited while visiting on a tourist visa.

**Indonesian Law** is very hard on drug offenders; the death penalty is regularly applied on narcotics couriers.

**Driver's License** A valid international driving license is required. Rental car insurance is highly recommended; Drive carefully: traffic rules are not followed as well as in the west. Accidents are frequent.

**Currency** Indonesian Rupiah. Ex-



Map of Bali. INSET: Map of Indonesia

since early 2002. Credit cards are accepted by most higher end resorts and businesses. Payment in US\$ cash and travel checks is widely accepted.

**Dive Season** All year round; Underwater visibility varies 15 to 35 meters during dry season, 10 to 20 meters during wet season

**Decompression Chamber** 

Hyperbaric Medical Department Sanglah General Hospital USUP Sanglah Denpasar Jl. Diponegoro DENPASAR 80114 BALI, INDONESIA tel 62-361-227911 fax 62-361-22426

info@sanalahbalihospital.com www.sanglahbalihospital.com

Rumah Sakit Angkatan Laut

(Navy Hospital) Jl. Bendungan Hilir No.17 JAKARTA 12950, JAVA, INDONESIA Tel: +62-(0)21-2524974

Web Sites

Bali Tourism Authority www.balitourismauthority.net

Bali Guide www.baliguide.com

Scuba Seraya www.scubaseraya.com



